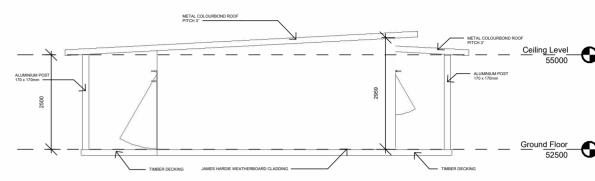
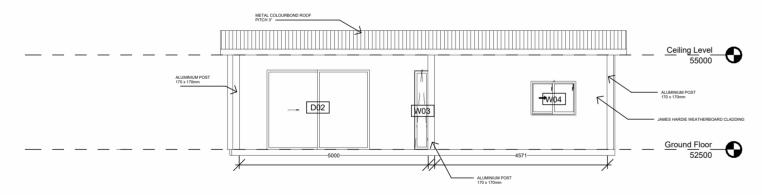


1:100



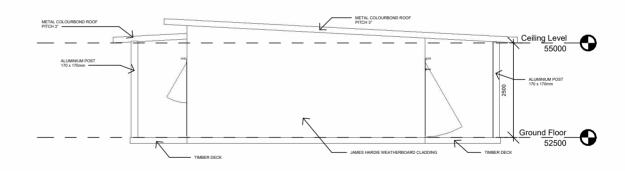
Side Elevation (East)

1:100



Rear Elevation (South)

1:100



Side Elevation (West)

1:100

A: LEVEL 1, 1-5 LINK ROAD, 136 EPSOM ROAD ZETLAND NSW 2017 P: (02) 8000 9150 E: PROJECTS@APPROVEALL.COM.AU W: APPROVEALL.COM.AU



The Builder shall check all dimensions and levels on site prior to construction. Notify any errors, discrepancies or omissions to the Architect. Refer to written dimensions only. Do not scale drawings. Drawings shall not be used for construction purposes until issued for construction. This drawing reflects a design by ApproveAll Town Planning and is to be used only for work when authorised in writing by ApproveAll Town Planning.

All boundaries and contours are subject to detailed site survey. All levels to Australian Height Data. It is the contractors responsibility to confirm all measurements on site and locations of any services prior to work on site.

All documents here within are subject to Australian Copyright Laws.



DATE 30/04/2024

30/04/2024PROJECT NUMBER

AA137 SCALE

1:100 @ A3

MR MOHAMMAD KHAN PROJECT ADDRESS

73 BRUNKER ROAD, YAGOONA NSW 2199

REVISION	DATE ISSUED
А	04/04/2024
В	30/04/2024
	A

DRAWING	
PROPOSED FLOOR PLANS	
PROJECT	

PROPOSED SECONDARY DWELLING

PROJECT STATUS

DA APPROVAL

DRAWING ID REVISION

--- В